

Abandonment Case WAB17-0006

Washoe County Planning Commission

February 6, 2018

SCHAMBACK

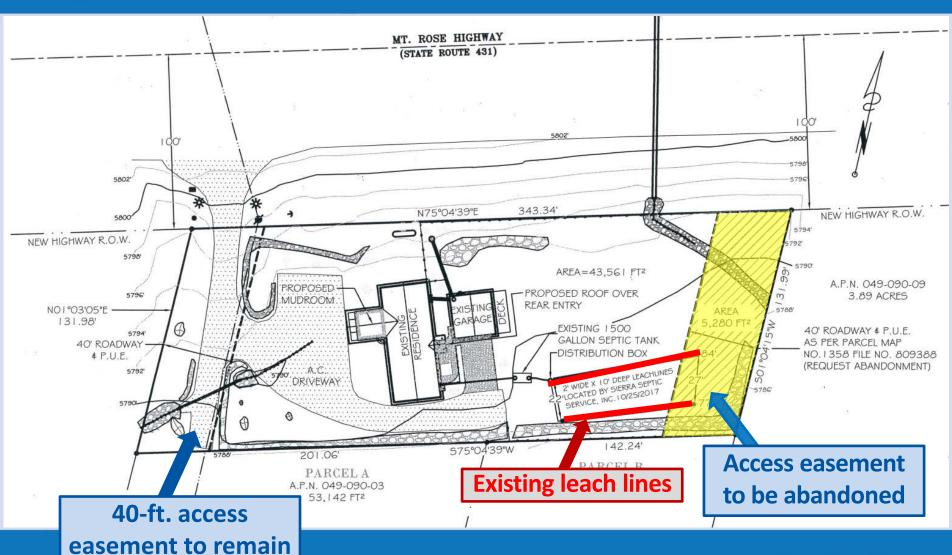


Vicinity Map

- 16220 Mt. Rose Hwy
 (APN 049-090-01)
- Immediately south of Mt. Rose Highway
- Low Density Suburban
- 1 acre



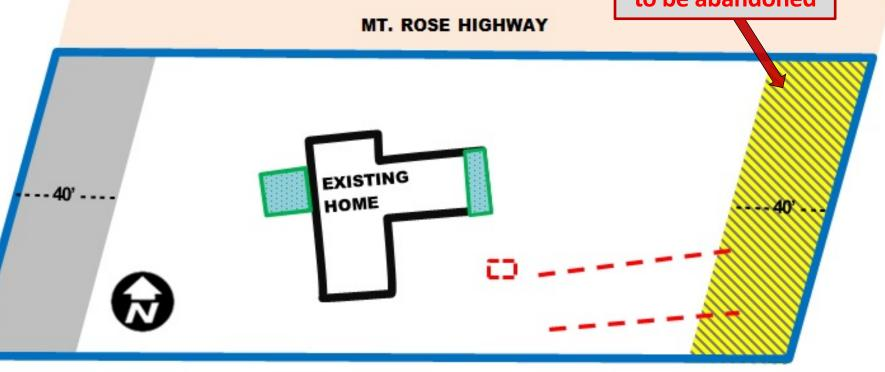
Site Plan





Simplified Site Plan

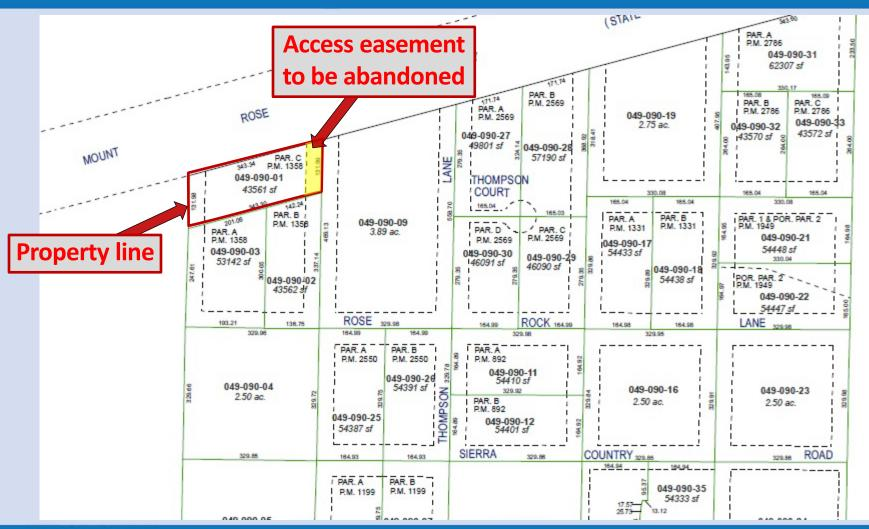
Access easement to be abandoned



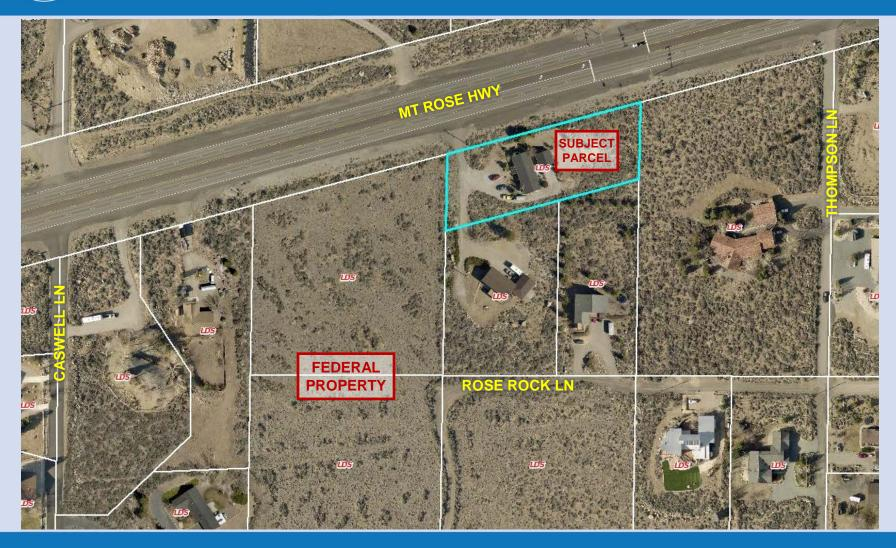




Assessor Map



Aerial View









- Washoe County Community Services Department
 - Planning & Building
 - Engineering & Capital Projects
 - Utilities
 - Regional Parks & Open Space
- Washoe County Health District
- Truckee Meadows Fire Protection District
- Regional Transportation Commission
- US Bureau of Land Management
- US Forest Service
- Washoe-Storey Conservation District
- AT&T, NV Energy, TMWA, Charter and Paiute Pipeline

- 4 adjacent/nearby property owners
- Legal notice in RG-J
- No comments received

- NRS allows Planning Commission to vacate patent easements no longer needed for public
- No properties negatively affected by request
 - Adjacent properties have alternative developed access

Abandonment Findings

- 1. Consistency with Master Plan & Area Plan
- 2. No detriment to the public
- 3. Existing easements

PLUS

4. Public purpose

I move that, after giving reasoned consideration to the information contained in the staff report and received during the public hearing, the Planning Commission approve, with the conditions included as Exhibit A to this matter, Abandonment Case WAB17-0006 for Harold Schamback, having made all three findings in accordance with Washoe County Code Section 110.806.20, and the additional finding required by NRS for government patent easements.